



## **DISCLAIMER**

The information contained in this Presentation and all other information provided (whether in writing or otherwise) is confidential and has been prepared to assist the recipient in evaluating the business and prospects of Dalaroo Metals Ltd ("Dalaroo") or the Company.

No representation, warranty or undertaking, express or implied, is made and no responsibility is accepted by Dalaroo as to the accuracy, currency or completeness of any part of this Presentation or any further information supplied by or on behalf of Dalaroo in connection with Dalaroo.

Nothing contained in this Presentation or any other written or oral communication transmitted or made available to the recipient is, or shall be relied upon as, a promise or representation and no representation or warranty is made as to the accuracy or attainability of any technical or financial information set out in this document. Recipients must make their own investigations and inquiries regarding all assumptions, risks, uncertainties and contingencies which may affect the future operations of Dalaroo.

Dalaroo does not accept liability for any loss or damage suffered or incurred by the recipient or any other person however caused (including negligence) relating in any way to this Presentation, including, without limitation, the information contained in it, any errors or omissions however caused, or the recipient or any other person placing any reliance on this Presentation, its accuracy, completeness, currency or reliability.

Dalaroo does not accept any responsibility to inform the recipient of any matter arising or coming to its notice which may affect any matter referred to in this Presentation.

Dalaroo has not authorised any person to make any statements or representations, which are not expressly contained in this Presentation.

To the maximum extent permitted by law, any liability of Dalaroo to a recipient or to any other person arising out of this Presentation is expressly disclaimed and excluded.

This report may include forward-looking statements. Forward-looking statements include, but are not limited to, statements concerning the planned exploration program and other statements that are not historical facts. When used in this report, the words "could", "plan", "estimate", "expect", "intend", "should" and similar expressions are forward-looking statements. Although Dalaroo believes that its expectations reflected in these forward-looking statements are reasonable, such statements involve risks and uncertainties and no assurance can be given that actual results will be consistent with these forward-looking statements.

The statements and information contained in this report are not investment or financial product advice and are not intended to be used by persons in deciding to make an investment decision. In releasing this report, Dalaroo has not considered the objectives, financial position or requirements of any particular recipient. Accordingly, potential investors should obtain financial advice from a qualified financial advisor prior to making an investment decision.



## **INVESTMENT ATTRIBUTES**

EXPLORING NEW MAFIC NICKEL-COPPER-PGE & BHT PROVINCES IN WA





### FIRST MOVER ADVANTAGE

Namban Ni-Cu-PGE and Lyons River Pb-Zn-Cu-Ag projects occupy a large land position totalling 1,140 km<sup>2</sup> with the scale to host significant sized orebodies. Significant SEDEX/BHT discovery potential at Lyons River.



### **CLEAR STRATEGY FOR VALUE CREATION**

Two projects with multiple high quality drilling targets, that have significant potential to yield economic and world class discoveries.



### HIGHLY ATTRACTIVE LOCATION

Largely unexplored, 80km north of the Chalice Mining's recent Julimar discovery and close proximity to road, rail and port infrastructure.



### **STRONG LEADERSHIP TEAM**

Management expertise that spans grassroots exploration, resource definition drilling, project development, operations, capital raising and corporate governance



## **CORPORATE OVERVIEW**

### **ASX:DAL**

### **Board & Management**



DAVID QUINLIVAN
Chairman



ROBERT BEECK
Non-Executive Director



**HARJINDER KEHAL Managing Director** 



DAVID PETERSON
Company Secretary

**54M**Ordinary Shares

A\$7.56M Market Cap 13M
Options (Unlisted)

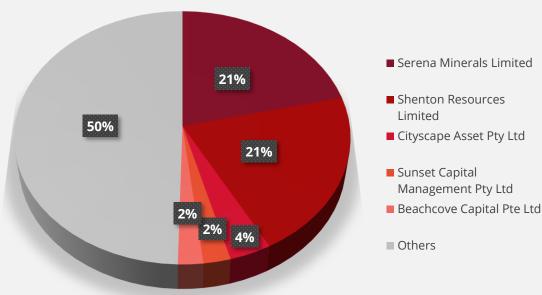
\$3.86M

Cash Balance
(31 December 2021)

A\$0.14
Share Price
(close 31 January 2022)

Debt (30 September 2021)

### **Major Shareholders**





# HIGH QUALITY ASSETS TIER 1 JURISDICTION, WA

## 1. Namban Project: Mafic Ni-Cu-PGE

- Large unexplored ground package (437 km²) located in the mid-north wheatbelt, prospective for magmatic intrusion related Ni-Cu-PGE (Platinum Group Metal) deposits
- New detailed drone aeromagnetic surveys completed have outlined multiple magnetic intrusions/anomalies
- The Namban Intrusive nickel targets setting are akin to the recent Chalice Mining Julimar discovery
- High-Order PGE\* results outlined, Cattady PGE-Ni-Cu anomaly with PGE values of up to 97ppb defined over a 1km strike length and peak anomalous values of 642 ppm Ni and 226 ppm Cu.
- Manning strong Au (224ppb) and moderate Pd (12ppb) anomalies including peak value of 528 ppm Cu

## 2. Lyons River Project: BHT¹/SEDEX² Pb-Zn-Cu-Ag

- Strategic land position of (703 km²) in an emerging SEDEX/BHT (Broken Hill style) province
- Historical first pass RC and EIS diamond drilling has intersected base metal sulphides galena, sphalerite and chalcopyrite. Diamond drilling has returned several promising
  anomalous lead and zinc zones with high-grade intersection of 0.2 m of 3.05% Pb, 1.37%
  Zn and 3g/t Ag validating a BHT/SEDEX deposit model.
- Maiden 8 hole RC drill program totaling 1,989m successfully completed. Awaiting results
- Five Pb-Zn soil geochemical prospects identified at Lyons River within a Proterozoic basin setting covering an area of 30 km by 10 km in addition to the Four Corners prospect with infill geochemical surveys underway





# 1. NAMBAN PROJECT (Ni-Cu-PGE)

### HIGHLY PROSPECTIVE LOCATION

- Major tenement pegging activity since April 2020 and increased levels of exploration now underway in this new Ni-Cu-PGE prospective terrane
- Ground position dominated by Chalice Mining ASX:CHN (market cap \$2.62B) (Julimar)
- Other companies active nearby include:
  - Minerals 260 (market cap \$125.4M)
  - DevEx Resources (market cap \$135M)
  - Caspin Resources Yarrawindah Brook (market cap \$61M)
  - Todd River –Berkshire Valley (market cap \$50M)
  - Pursuit Resources Calingri (market cap \$21.5M)
  - Mandrake Resources market cap \$23m)
  - Enegex Miamoon & Miling (market cap \$11M)
  - Sirius Resources Three Springs



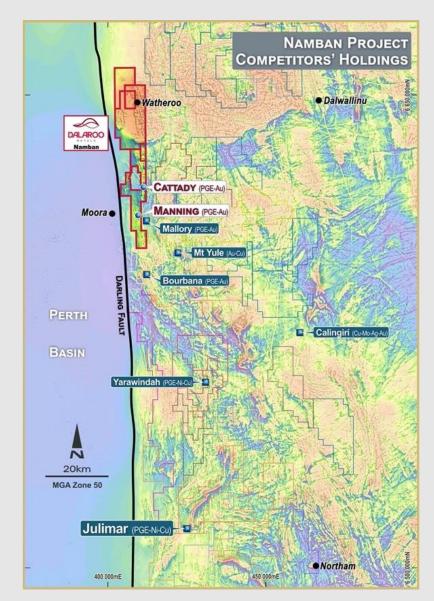
- Location: 150 km 250km north of Perth, WA
- Tenure: 437 km<sup>2</sup> tenement package (6 granted ELs)
- Ownership: 100% (beneficial/or controlled interest)



# 1. NAMBAN PROJECT (Ni-Cu-PGE)

### SETTING SIMILAR TO JULIMAR

- 100% unexplored ground package held since 2016 that's prospective for magmatic intrusion related Ni-Cu-PGE deposits in the Jimperding Metamorhic Terrane in the midnorth wheat belt
- Three new drone aeromagnetic surveys over the Namban Project area have defined magnetic intrusions/ anomalies prospective for Ni-Cu-PGE mineralisation similar to Julimar.
- Landowner access agreements being progressed over the Namban Project tenure

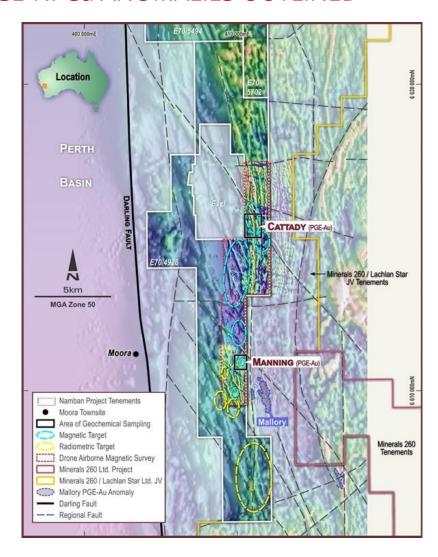




# 1. NAMBAN PROJECT (Moora Area)

### MULTIPLE MAGNETIC/RADIOMETRIC TARGETS AND TWO PGE-Ni-Cu ANOMALIES OUTLINED

- Tenements cover a strike distance of 60 km, adjacent to the crustal scale Darling Fault, on the western margin of the Archaean Yilgarn Craton
- Multiple targets and some with similar geophysical signatures to MI6 Mallory Anomaly outlined at Namban
- Strong PGE-Ni-Cu geochemical anomalism (Cattady anomaly) defined by two phases of geochemical sampling confirming exploration potential
- An area of strong Au and Pd (Manning anomaly) defined from first pass geochemical sampling

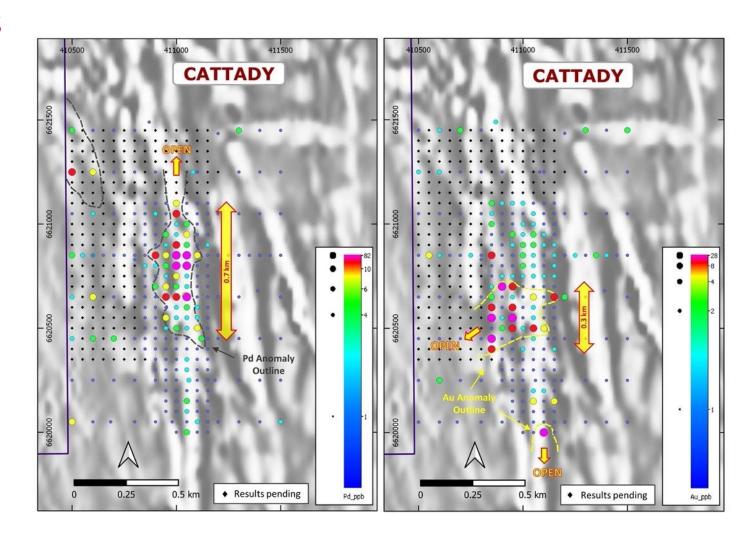




# 1. NAMBAN PROJECT (CATTADY ANOMALY)

### HIGH-ORDER PGE\* AND Au RESULTS

- Cattady PGE-Ni-Cu anomaly with PGE values of up to 97ppb and peak anomalous values of 642 ppm Ni and 226 ppm Cu defined over a 1km strike length. This emerging anomaly remains open along strike
- High order Au anomaly adjoining to the south-west of Pd anomaly, over a strike length of 330m with values up to 28ppb which remains open to the west
- Follow up 50m X 50m infill and strike extension geochemical sampling completed and results awaited. Will be utilised to formulate our maiden AC drilling programme this quarter.

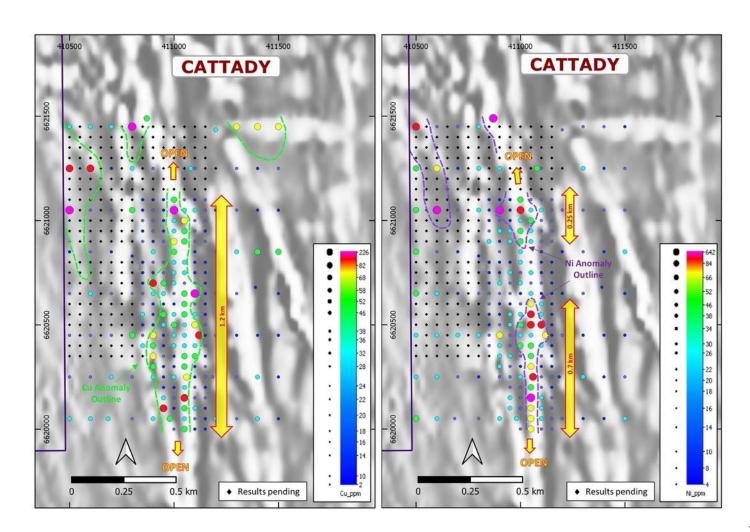




# 1. NAMBAN PROJECT (CATTADY ANOMALY)

### GEOCHEMICAL SAMPLING RESULTS - CATTADY PGE-Cu-Ni

- Multi-element (Ni-Cu-Fe) responses appear to broadly reflect both lithology and regolith.
- A north-south trending magnetic high appears anomalous in a number of elements, while there is a suggestion of an NNE trending cross structure, which is anomalous in Pd, where it intersects the north-south magnetic high.
- North-south high may reflect a mafic or ultramafic rocks.

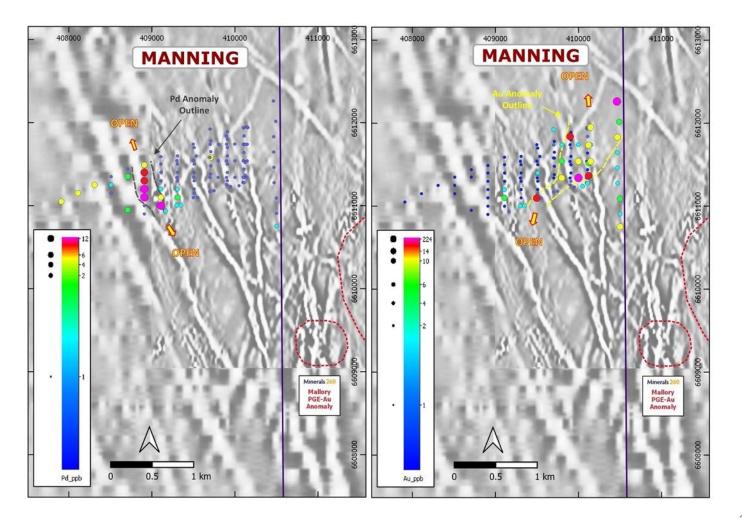




# 1. NAMBAN PROJECT (MANNING ANOMALY)

### GEOCHEMICAL SAMPLING Au and Pd RESULTS – MANNING ANOMALY

- Manning is located a distance of 7.5km to the south of Cattady and lies adjacent Minerals 260's (ASX: MI6) Mallory PGE-Au anomaly.
- Geochemical sampling spaced on an ~200m X 100m pattern, has defined an area of Au and Pd anomalism. The Au anomaly has a **peak value of 224 ppb** and covers an area of 1.5km X 0.75km and lies on the eastern boundary of the Namban Project tenement E70/4928.

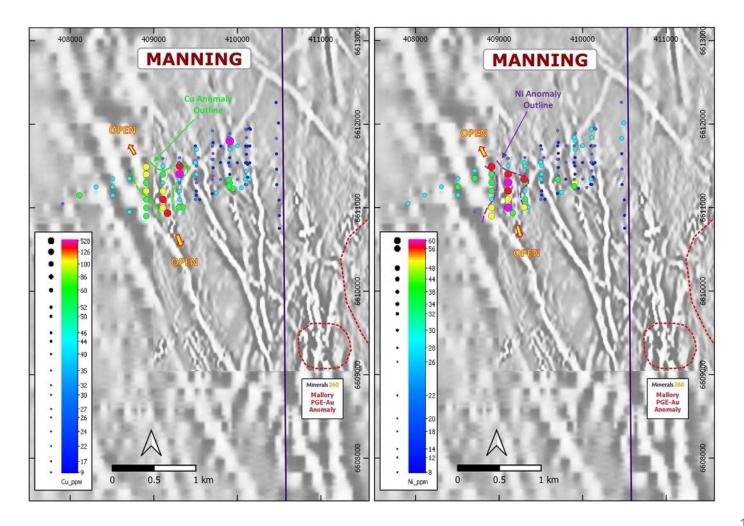




## 1. NAMBAN PROJECT (MANNING ANOMALY)

### GEOCHEMICAL SAMPLING RESULTS - MANNING ANOMALY

- The Pd anomaly with a peak value of 12ppb is located to the west over an area of 250m X 600m and is coincident with Cu, Ni and Chromium (Cr) anomalies.
- Anomalous multi-element responses appear to be associated with a NNW trending magnetic feature and surrounding a small magnetic high. The Pd response is slightly offset to the north-east. High Fe concentrations are associated with a Th radiometric high, confirming the surface materials are more ferruginous, suggestive of mafic-ultramafic rocks at depth.

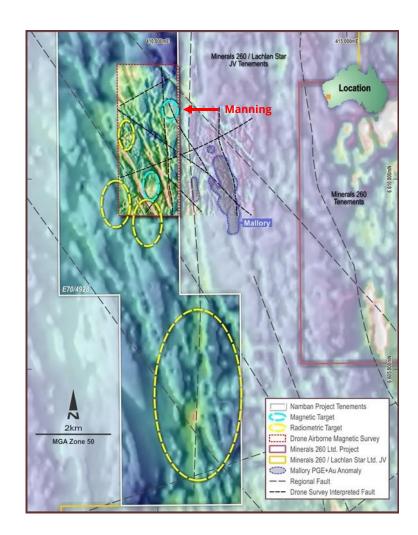


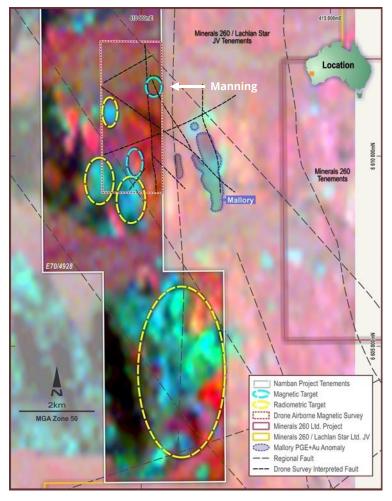


# 1. NAMBAN PROJECT (Moora Area)

### MANNING PLUS ADDITIONAL MAGNETIC & RADIOMETRIC TARGETS OUTLINED

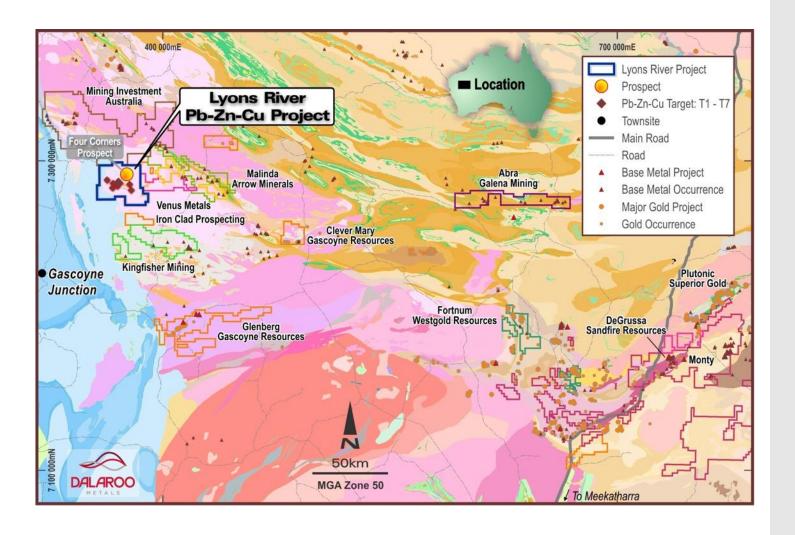
- Structural and coincident "radiometric lateritic" signatures evident in Dalaroo's Moora area UAV magnetics survey results along with interpreted NW structures/trends extending from the Mallory anomaly
- Large radiometric response covering a strike length of 4km outlined in the government 200m spaced data extending into the southern part of E70/4928







### FIRST MOVER ADVANTAGE



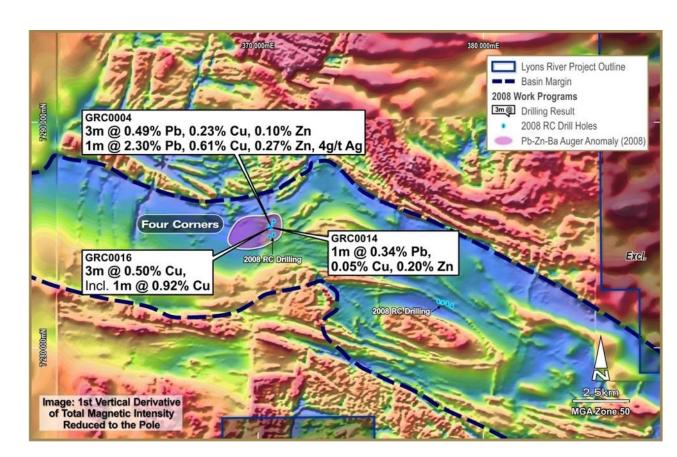


- Location: 200 km ENE of Carnarvon, WA in the Paleoproterozoic Morrisey Complex
- Tenure: **703 km²** tenement package (7 granted ELs)
- Ownership: Dalaroo Metals Ltd 100%



### GEOLOGICAL SETTING – HISTORICAL EXPLORATION

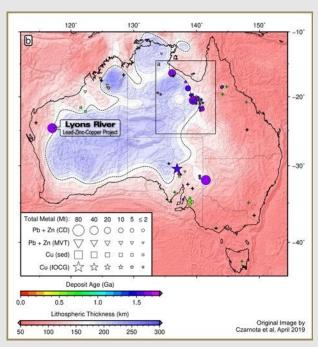
- Proterozoic age folded sedimentary basin in the Mutherkin Zone, Gascoyne Province
- Anomalous Pb-Zn and Ba zones outlined from reconnaissance (BHP) and systematic geochemical sampling (Altera Resources and Serena Minerals)
- First pass shallow RC drilling in 2008 had intersected Pb, Cu and Zn sulphide mineralisation (galena, sphalerite and chalcopyrite) within a SEDEX/BHT lithological package. Grades of 2.3% Pb, 0.3% Zn, 0.9% Cu & 4g/t Ag
- Widespread occurrences of zinc rich gahnites, over the project area (outlined by GSWA and BHP stream sediment sampling)

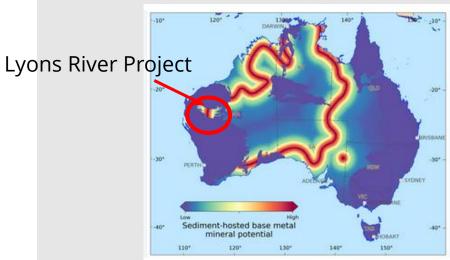




### "SWEET SPOT" LOCATION FOR SEDEX/BHTs

- Geoscience Australia April 2019 study (Czarnota et al), using surface wave tomography and a parameterisation for anelasticity at seismic frequencies shows 85% of world's sediment hosted base metal deposits occur within 200km of the edges of thick lithosphere.
- The Australian model shows striking correlation between major sediment hosted deposits and edge of thick lithosphere, defined by 170km LAB contour.
- The "Sweet spot." The Lyons River Project is located 160km away on Australian 170km LAB\* contour.





LAB –lithosphere-asthenosphere boundary

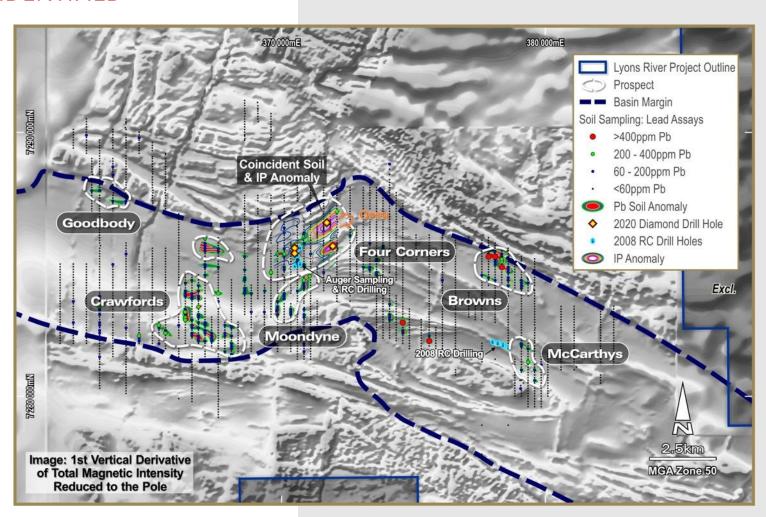


### FIVE SURFACE GEOCHEMICAL TARGETS IDENTIFIED

- Browns: 2km x 1km Pb-Zn soil and rock chip anomaly (peak Pb & Zn values over 1000ppm)
- Crawfords: 3km X 2km Pb-Zn-Mn soil anomaly
- Moondyne:2km X 1km Pb-Zn soil anomaly
- McCarthy:1km X 0.5km Pb-Zn soil geochem anomaly
- Goodbody:1km X 0.5km Pb-Zn soil geochem anomaly

Further infill geochemical sampling underway at all of the above targets

Pb Zn geochemical targets identified by three phases (by Serena Minerals from 2017 to 2020) of systematic soil sampling now narrowed to 250m by 100 or 50m pattern covering a **22 km long by up to 12 km** basin wide prospective stratigraphy




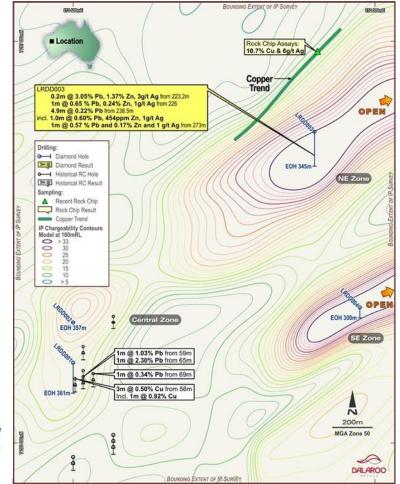


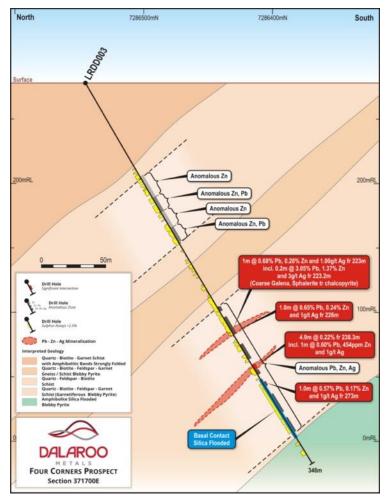
# 2. LYONS RIVER PROJECT (Four Corners)

### EIS DIAMOND DRILLING INTERSECTS SEDEX/BHT MINERALISATION

 Diamond hole LRDD003 assays returns promising anomalous lead and zinc zones including a higher-grade intersection of 0.2m of 3.05% Pb, 1.37% Zn and 3g/t Ag







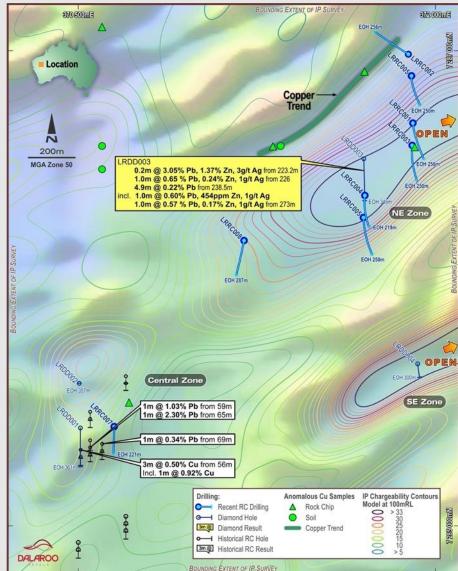


# 2. LYONS RIVER PROJECT (Four Corners)

### MAIDEN RC DRILLING PROGRAMME COMPLETED

- Eight holes drilled for 1,989m testing:
  - Extensions to primary lead and zinc sulphide mineralisation intersected in recent EIS funded diamond drill hole LRDD003 (0.2m @ 3.05% Pb, 1.37% Zn and 3 g/t Ag from 223.2m) along the strike extent of the NE zone of the Induced Polarisation (IP) anomaly.
  - Eastern strike extension of the lead (2.3%), copper (0.9%), zinc (0.3%) and Ag (4gt/) base metal mineralisation at the Central zone
  - o To obtain greater understanding of the metamorphosed stratabound sequence of pyritic psammitic and pelitic rocks and corresponding anomalous Pb-Zn geochemistry.
- Samples dispatched for multi-element analysis, with results awaited.



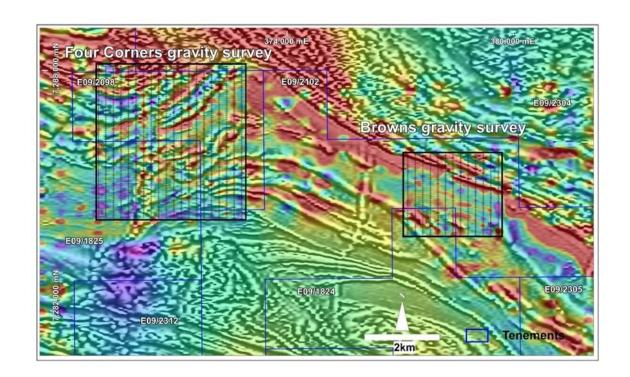





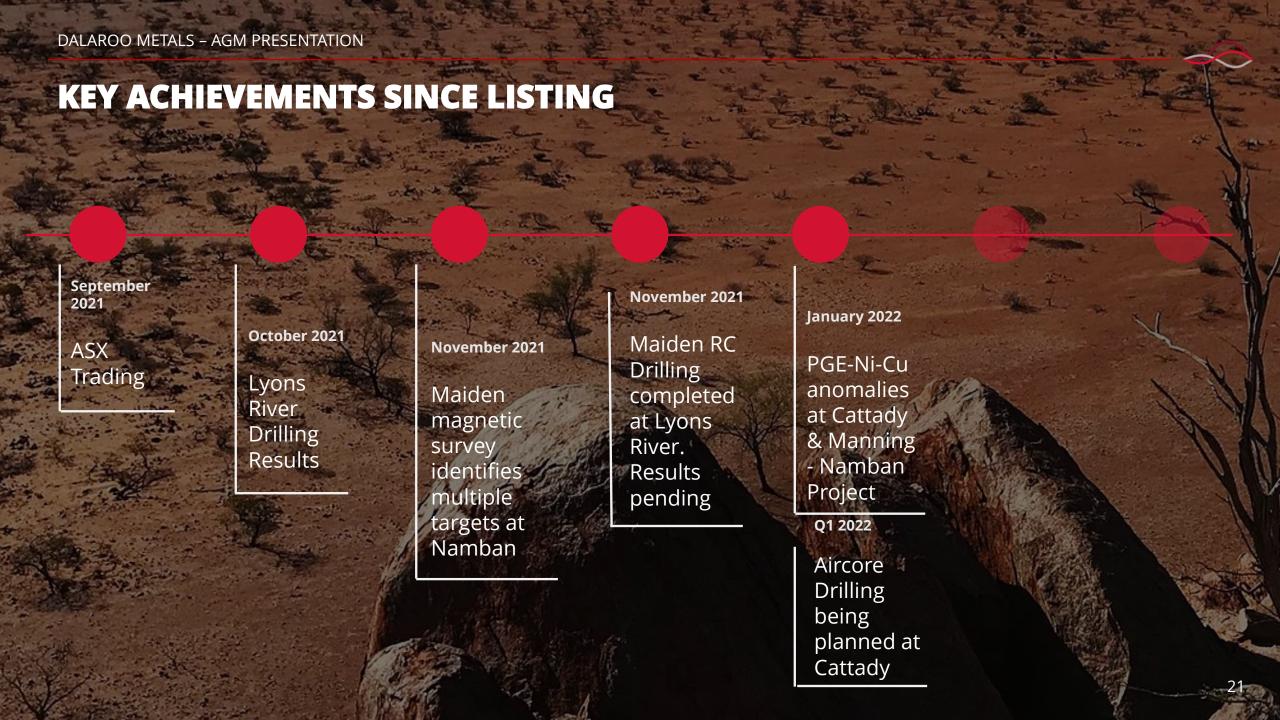
# 2. LYONS RIVER PROJECT

### **GRAVITY SURVEYS AT FOUR CORNERS & BROWNS PROSPECTS**

- Gravity surveys completed at line spacing of 200m and station spacing of 50m during September quarter 2021
- Designed to provide a better understanding of the structural framework at these prospects. Data being analysed









## **UPCOMING NEWSFLOW 2022**



Project	Q1	Q2	Q3	Q4
Namban			CROPPING SEASON - LIMITED ON GROUND ACCESS	
Cattady Anomaly	Infill and extension Auger geochemical sampling. Cattady - 3,000m AC drilling	Ground EM and 2,000m RC and or diamond drilling.	2,000m RC drilling	
Moora magnetic anomalies cluster	Auger geochemical sampling	2,000m First pass AC drilling	Ground EM and follow RC drilling	
Watheroo Chonolith & Longreach magnetic target	Drone magnetic survey and Auger geochemical sampling		2,000m First pass AC drilling	Ground EM over defined targets
Three Springs magnetic target		Drone magnetic survey and Auger geochemical sampling		2,000m First pass AC drilling
Lyons River				
Four Corners	CYCLONE/WET SEASON - Review of geological, geophysical, gechemical	Downhole/radial and surface IP surveys	2,000m RC drilling	
Browns	datasets collected, updated geological interpretations, planning/targeting and heritage	2,000m First pass AC drilling	IP Surveys and 2,000m RC drilling	
Moondyne, McCarthys and Goodbody	surveys for 2022 field season	Infill Soil geochemical sampling	2,000m First pass AC drilling	



## **INVESTMENT ATTRIBUTES**

**EXTENSIVE LICENSES** 

13 exploration licences covering 1,140km<sup>2</sup> over both projects with the scale to host significant ore bodies

FIRST MOVER ADVANTAGE

Lyons River Promising primary base metal sulphides intersected in in EIS funded Diamond drilling with an intersection of **0.2 m of 3.05% Pb, 1.37% Zn and 3g/t Ag** validating a BHT/SEDEX deposit model

HIGHLY PROSPECTIVE

Namban Project (Ni-Cu-PGE) in close proximity to the Chalice Mining's Julimar discovery. Two PGE-Ni-Cu anomalies outlined - Cattady & Manning. PGE values of up to 97ppb and peak anomalous values of 642 ppm Ni and 226 ppm Cu defined over a 1km strike length at Cattady. AC drilling planned to commence in March Quarter 2022

**INFRASTRUCTURE** 

Namban Project – close to road, rail and port infrastructure nearby due to Wheatbelt location





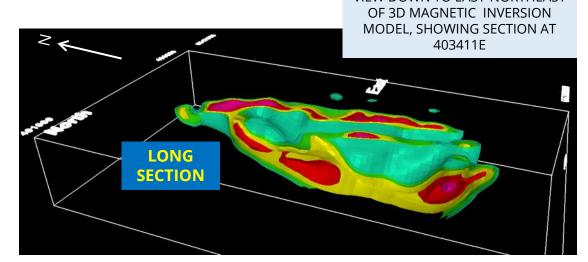
# **APPENDIX 1 – NAMBAN PROJECT**

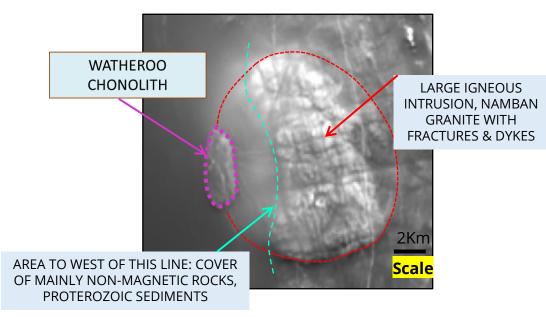


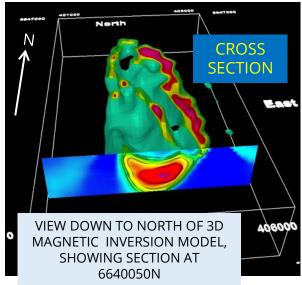
## **NAMBAN - WATHEROO CHONOLITH**

- Significant mafic intrusion covering an area of 5 km X 2 km located at Yilgarn Craton/crustal Darling Fault boundary. Prospective for Ni-Cu chonolith type deposits recognised in 2017
- Magnetic source rocks are inferred to be close to the surface
- 3D magnetic data modelling shows an overall structure which appears to be a synformal keel
- First pass reconaissance stream sediment sampling has returned Cu values of up to 80ppm

Detailed drone magnetic survey to commence March Quarter
 2022



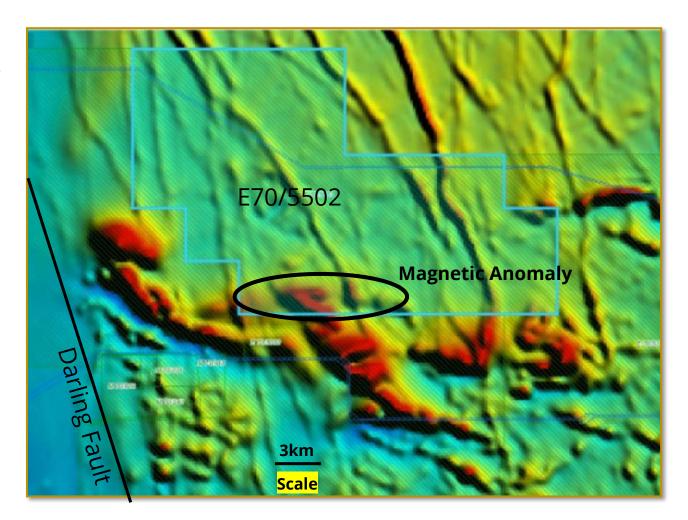






## **NAMBAN - THREE SPRINGS AREA**

- Granted exploration licence, covers 80 square kilometres. Located approximately 250 kilometres north of Perth, within the northern Wheatbelt of Western Australia
- Geological Survey of Western Australia 1:250 000
  Perenjori map sheet shows outcrops of maficultramafic intrusions within Dalaroo tenement
  and immediate surrounding area
- Aeromagnetic TMI imagery has identified the northern extension of an intrusive body prospective for magmatic Ni-Cu-PGE mineralisation immediately adjacent to crustal scale Darling Fault, to the west
- Adjacent ground held by ASX:S2R (Three Springs Project)

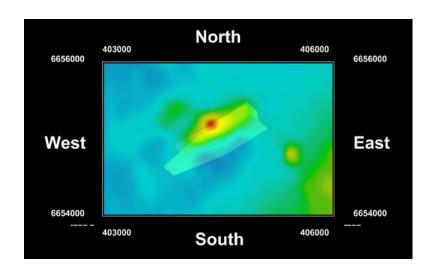


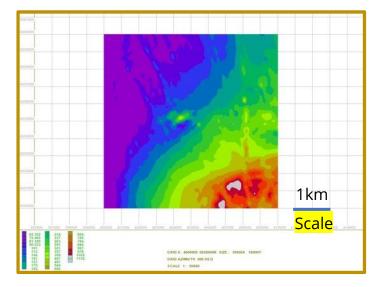


## **NAMBAN - LONGREACH**

- "BULLSEYE" magnetic anomaly
- Covers an area of 1.2 km x 0.4km
- Possible mafic intrusion prospective for Ni-Cu deposits on the northern edge of Namban granite
- Largely unexplored. First pass soil sampling over some of the magnetic intrusion target will commence immediately after listing







BE – Total Magnetic Intensity image



## **COMPETENT PERSONS STATEMENT**

The information in this announcement that relates to Exploration results is based on information compiled by Dalaroo Metals Ltd and reviewed by Mr Harjinder Kehal who is the Managing Director of the Company and is a Registered Practicing Geologist and Member of the AusIMM and AIG. Mr Kehal has sufficient experience that is relevant to the style of mineralisation, the type of deposit under consideration and to the activities undertaken to qualify as a Competent person as defined in the 2012 edition of the "Australasian Code for Reporting of Exploration Results, Mineral Resources and Ore Reserves". Mr Kehal consents to the inclusion in this announcement of the matters based on this information in the form and context in which it appears.

#### Information contained in this Presentation

The following announcements were lodged with ASX and contain information that has been referenced in this Presentation.

- Pb-Zn-Ag results support BHT/SEDEX-style Prospectivity at Lyons River: 25 October 2021
- Maiden magnetic survey identifies multiple targets at Namban :15 November 2021
- Maiden RC drilling commences at Lyons River: 16 November 2021
- High-order PGE\* results from initial geochemical sampling at Namban Project, WA: 7 December 2021
- Successful completion of RC drill program at Lyons River: 14 December 2021
- Two Pd-Au anomalies Cattady and Manning outlined at Namban: 27 January 2022

The Company confirms that it is not aware of any new information or data that materially affects the information previously reported.